GIS Project Status – Agency Map Viewers Pilot Project August, 2021

Objectives

- Survey state agencies to establish needs/skills with respect to geospatial data management and publishing
- Test collaborative web-mapping application model by developing governance structure and infrastructure
- Develop/deploy agency mapping site(s) that provide public access to NHDOT & NHDES enterprise data sets

Benefits

- · Reduces redundancy and enhances effectiveness among agencies deploying web mapping applications
- Increases utilization of spatial data assets
- Improves information-sharing, coordination, and collaboration among the state's GIS stakeholders.

Accomplishments

- UNH provided general system/technical support for servers hosting viewer applications, continued to assist with drafting domain descriptions, completed draft of Platform domain documentation, and participated in virtual work group meetings.
- NHDES continued review of draft domain descriptions, viewer maintenance, managed map services and feature layers, assisted with platform access, provided technical support, and participated (when available) in virtual work group meetings.
- NHDOT Organized and hosted virtual work group meetings and assisted and directed the development of the draft Platform domain documentation.
- · All participate in weekly virtual work sessions, subject to availability.

Project Status:

Issues/Risks

 No issues or risks were identified over the past month. that affect the project objectives or budget.

Changes

No changes.

Cost

- DoIT capital budget funds in the amount of \$201,871 awarded to GRANIT, Earth Systems Research Center, UNH, to coordinate assessment. Funds provided through state/UNH cooperative agreement that specifies invoicing based on costs incurred
- Time of GIS TAC Task Force members and agency staff participation not charged to this project. Estimate to be provided after initial project meeting.

Stakeholders

Sponsor Organizations: DoIT

Project Sponsor: **Denis Goulet** Project Manager: **David Justice**

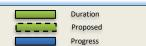
> Participants: **GIS Technical Advisory**

Committee Task Force, GIS Technical Advisory Committee, NHDOT staff,

NHDES staff

On Track Not Started At Risk On Hold Off Track Completed

Timeline



Project Milestone Develop project plan & schedule Julv 18

Identify initial agency applications Oct 18

Initial Geocortex applications built

Complete initial testing of applications

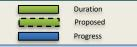
Complete help documents/videos

Solicit/implement feedback on apps Release Geocortex agency viewers

Identify/scope second applications Develop/launch second applications

Produce final guidance documents

Project closeout



Month/Yr

Mar 19

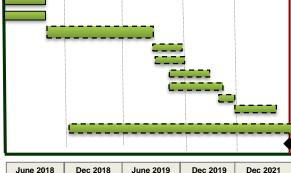
0 June 19 @

Dec 21 G Oct 21

Nov 19 **G**

Dec 19 **G** Dec 20

Dec 21 Dec 21 G



DoIT Project Status Summary v.2017.08.09